

#### Welcome

Welcome to 'Tom Weir's Loch Lomond Wonderland' - a very special place that for many years was the home of Tom Weir, Scotland's most loved mountain man and one of Scotland's greatest storytellers and conservationists.

Through his writings and broadcasts Tom introduced several generations to the wonders of Loch Lomond and other parts of Scotland.

In this publication we share some of Tom's evocative insights into the rich and diverse cultural and natural heritage of Loch Lomond, which he wrote so passionately about in the Scots Magazine 50 years ago.

We also share some of the great work produced by 300 children from the 6 primary schools around Loch Lomond who have captured what they consider to be some of the loch's current day wonders in photographs, drawings, poems, paintings and short stories.

Through their work it is clear to see that the children love living in the Loch Lomond area and are as passionate as Tom was about the scenery, history, wildlife and nature of this wonderland.

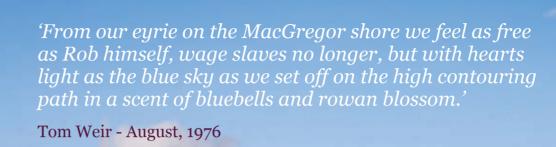
We hope this booklet will encourage you to explore, discover and enjoy 'Tom Weir's Loch Lomond Wonderland' and also support the ongoing efforts of the Friends of Loch Lomond & The Trossachs. It is the only independent conservation charity working to protect, promote and provide a range of services and projects, with the help of local businesses and volunteers, for the benefit of people and nature in the Loch Lomond area and the wider National Park.

You can support the Friends by becoming a member, visit: www.lochlomondtrossachs.org.uk

James Fraser, Chairman

Friends of Loch Lomond & The Trossachs June 2016








## **Tom Weir** 1914 - 2006

Mountaineer, photographer, naturalst, journalist, writer, broadcaster and conservation campaigner







Com Weir's origins in the midst of ■ Springburn's heavy engineering din and grime gave little hint of what he would become. Then again maybe his yearning for the unsullied beauty of wild places was an instinctive reaction to all of that- a lust for clean air and big horizons.

Tom did not shine at school, leaving aged 14 to a first job cutting firewood. He later progressed to a post as a grocery assistant, but it wasn't for him. A chance meeting with a kindred spirit on a train led to an impromptu camping trip and Tom was hooked. He had joined the army of young working-class men throughout industrial Britain who, in the aftermath of the First World War and the Great Depression, were answering to the call of the great outdoors. Any free time was now spent exploring the mountains, glens, lochs and islands of Scotland.



'We strike out for the twisting northern ridge of Ben Lomond crossing a big, peaty hollow where red deer rise from the hags and race for a rock outcrop to stand in elegance looking down on us.'

Tom Weir- August, 1976

© National Library of Scotland

Tom was 26 when war came again, but throughout his service as a gunner his thoughts were never far away from what he really wanted to do. After the war he worked for a few years with the Ordnance Survey before taking the plunge into a full-time career as a writer, journalist, photographer and climber. He published his first book, Highland Days, in 1948 and in 1949 began a 50 year association with the Scots Magazine, writing his regular column "Mv Month."

Tom's first love was still the mountains and in 1950 and 1952 he took part in 2 ground breaking expeditions to the Himalayas. There were many other mountaineering adventures, but in 1959, as he said himself, "at the dangerous age of 45,

Tom married his other love of many years, Rhona Dickson.

They settled a few miles south of Balmaha in the village of Gartocharn, where Rhona worked as headmistress of the local primary school.

Tom's output of books, articles, lectures and broadcasts, was astonishing and it culminated in 'Weir's Way,' the Scottish Television series which made him a household name. The show ran from 1976 to 1987 and Tom always appeared in his trademark Fair Isle jumper and toorie hat as he explored his country's landscapes, wildlife and history. ('Weir's Way' has since been repeated a number of times and it still gets record ratings)

won many awards and accolades including the first ever John Muir Award for Lifetime Achievement. He was vice-president of the Scottish Rights of Way Society, an executive member of the Scottish Wildlife Trust, and president of the Scottish Mountaineering Club from 1984 to 1986. He was also a founding member and Honorary Vice-President of the Friends of Loch Lomond and The Trossachs and a tireless and influential campaigner for protecting Loch Lomond.

In a long and prolific career, Tom

#### Written by John Urguhart

Vice-Chairman Friends of Loch Lomond & The Trossachs





# My Loch Lomond

Sunday morning in Gartocharn where I live, and I am up early to enjoy a few hours on the marshes of Endrick Mouth before the world is awake.

This is a time when I don't want company, but like to let my mind dwell only on the sights and sounds of the Loch Lomond shore.

Each day has its own mood. This one has vigorous clarity. The crags of nearby Conic Hill are grey. The heather is richly warm. Yellow water lilies float with pink persicaria in the pools. The white blocks of quartz

near the top of Ben Lomond sparkle like snow, and cloud shadows float across the knobbly peaks of the Arrochar Alps.

It is not so much a walk I am taking as a series of stops, to enjoy the little things that tell how the breeding time-clock is ticking: mergansers with big flotillas of fluffy youngsters, the plumper shelduck which nest in rabbit holes. The vividly black-white-and-red adults are swimming about with bundles of striped young. Alarmed, a dozen of the youngsters try to keep up with mother, who puts on a spurt.

I am on a narrowing strip of land of shallow lagoons which ends at the Ring Point where the River Endrick discharges into the loch. These lagoons are former mouths of the Endrick, before the river was pushed back by ridges of sand thrown up in winter storms over the past 200 years or so.

I put up my binocs towards Balmaha and instantly I am alerted by the slow wingbeats and sailing of a large bird of prey with a white head. The chocolate mantle and light underparts are very familiar to me, for ospreys have been turning up here for a few years, and twice I have had the good luck to see them plumping in and taking a fish before my eyes.





This one wastes no time. It drops steeply from 500 feet, hits the water with a splash, is under for a moment but seems to be having some trouble rising, bashing its wings on the water several times to lift off hoisting a hanging fish that appears to be hooked by one talon. The osprey seems to be off balance, and with an awkward swerve drops back into the water and goes under with the fish.

It reappears, seems to be swimming for a moment, then after a few slaps with its wings on the water up it goes, and this time the big fish—a pike I think—is gripped by the middle and is being slung head-first and neatly horizontal as I watch the bird flapping vigorously to gain height.



An extract from an article by Tom Weir for Scots Magazine entitled My Loch Lomond, first published in July 1976

### — THE WALKERS WONDERLAND

About Loch Lomond I can claim one unwanted distraction. I know it from within as well as without, for with a friend, I've been overturned in the 60oft-deep middle stretch between Rowardennan and Inverbeg, clinging desperately to an upside-down canoe and buffeted by a June north-easter.

The story, which happened about 20 years ago, could be called "How to Lose £250 of Cameras," and I would have left them ashore had I known then that the easterly airt is the dangerous one for canoeing on Loch Lomond. My companion had just told me to stop worrying about the squalls that were rocking the canoe, when an arrowhead of advancing rain and wind struck. I remember the canoe sliding into a trough, being lifted on to the crest of a wave, and then neatly turning over.

There was not much hope of our cries being heard.

There was no time for fear as I strove to break free from a canoe which was holding me like a cork in a bottle. I had the strange vision of being in a dream, watching myself drown when my body was suddenly released and I felt myself going down and down into darkness.

Again I had the feeling of seeing myself as on film turning over in the water like a seal in a tank and breaking through a greenish roof into daylight.

In front of me was the upside-down canoe with my companion clinging to it, shouting my name. A few strokes and I was beside him, trying to get a grip as it spun awkwardly under our combined weight. "I was getting worried – you took a long time to come up," he said, I said it must have been my camera bag jamming my knees against the deck, acting as a plug.

After half an hour the cold was having a weakening effect on hands and arms. But we were lucky. We were spotted by two of our friends in single canoes. They came alongside and we transferred our grip from the over turned canoe to their sterns and were towed ashore by hard paddling.

To get warm, we ran up and down while our companions lit a bonfire on the beach. Clothing was wrung out, dry garments offered and a phone call was put in to Rowardennan to summon a vehicle to drive round the loch and take us back to the Youth Hostel.

This is what you call paying for your experience the hard way, and I felt lucky to have paid no more for it than a steep rise in insurance premium for the new cameras I'd bought.

From our eyrie on the MacGregor shore we feel as free as Rob himself, wage-slaves no longer, but with hearts light as the blue sky as we set off along the high contouring path in a scent of bluebells and rowan blossom. Below us, oak woods plunge to the shore and soon we are on the edge of the Cuilness gorge in a stronghold of the pied flycatcher.

Great views open behind us as we climb. Down across the loch is Inveruglas Isle, with the ruin of the McFarlane castle sacked by Cromwell. Beyond the plunge of the gorge are



the rocks of Craig Rostan, peppered with MacGregor ruins. Among them are some old charcoal-burning "bloomeries" for smelting iron. We throw ourselves down, necks reclining on rucksacks.

"You canny beat it," says Matt as he identifies the snow-veined peaks forming the headwall of Glen Falloch.

We can see the passes of the Lairig Arnan and the Dubh Eas which lead from Loch Lomond through to Loch Fyne, ancient cattle-droving routes which brought easy booty to the reiving MacGregors and McFarlanes, whose forays persisted long after they had died down in other parts of the Highlands.

The Government built a barracks at Inversnaid to contain Rob Roy, but he destroyed it before it could be completed—a far-seeing chief.

On again we strike east for the twisting north ridge of Ben Lomond, crossing a big, peaty hollow where red deer rise from the hags and race for a rock outcrop to stand in elegant grace looking down on us. An extract from an article by Tom Weir for Scots Magazine entitled The Walkers Wonderland, first published in August 1976



## The Story of Balmaha

Written by John Urquhart

Down through the centuries early settlers, clansfolk, farmers, fishermen, smugglers and industrialists have all used Balmaha Bay's sheltered natural harbour.

#### Get on the Loch

Today Balmaha is a destination for West Highland Way walkers as well as being a focus for those seeking ways to get out on the water, it has never been easier to enjoy the delights of the loch



Rowing boats can be hired from Balmaha Boatyard where you can also access an on demand ferry over to the nature reserve of Inchcailloch, as well as the historic mailboat cruise that calls at the loch's inhabited islands. During the summer months there is also a waterbus service from Balmaha Pier to the conservation village of Luss on the opposite shore of the loch.

#### **Clan Links**

Due to Loch Lomond's strategic location there is a rich history of deeply rooted clans and migrant nobility settled in the area by the monarchy.

Among those most closely associated with the area are the Earls of Lennox, the Colquhouns, MacFarlanes, MacGregors, Galbraiths and Buchanans. Ownership reflects the changing fortunes of the clans and later migrants.



#### **Whisky Smuggling**

Private distilling was restricted and finally banned in 1781. Also after the Act of Union in 1713 high excise duties were imposed on spirits and wine. This resulted in a growth illicit distilling in the Loch Lomond area.

Islands on the loch were considered remote enough to hide the illicit stills and there was a large scale operation on Inchfad with the whisky being landed and stored at Balmaha before being transported to Glasgow. At its peak during the Napoleonic period it is estimated that up to one hundred

gallons of whisky per day was smuggled from Loch Lomond to Glasgow.



© Deepstream Desig



'No camera can do justice to the peak upon peak which forms the whole northern horizon above the mirror to the sky that is the broad base of the loch, nearly five miles across, but saved from monotony by its archipelago of wooded islands.'





# Tom's Balmaha Discovery Trail

	TOTAL S Doct and along the way explore a forest,
	Take a 30 minute walk around Balmaha, starting and finishing at Weir's Rest, and along the way explore a forest,  Take a 30 minute walk around Balmaha, starting and finishing at Weir's Rest, and along the way explore a forest,  beaches and enjoy magnificent views of Loch Lomond and its nearby islands. Answer the questions (answers,  beaches and enjoy magnificent views of Loch Lomond and its nearby islands. Answer the questions (answers,  beaches and enjoy magnificent views of Loch Lomond and its nearby islands. Answer the questions (answers,  beaches and enjoy magnificent views of Loch Lomond and its nearby islands. Answer the questions (answers,  beaches and enjoy magnificent views of Loch Lomond and its nearby islands. Answer the questions (answers,  beaches and enjoy magnificent views of Loch Lomond and its nearby islands. Answer the questions (answers,  beaches and enjoy magnificent views of Loch Lomond and its nearby islands.)
ı	Take a 30 minute walk around balmand, sear of beaches and enjoy magnificent views of Loch Lomond and its nearby islands. Answer the questions (table of beaches and enjoy magnificent views of Loch Lomond and its nearby islands. Answer the questions (table of beaches and enjoy magnificent views of Loch Lomond and its nearby islands. Answer the questions (table of beaches and enjoy magnificent views of Loch Lomond and its nearby islands. Answer the questions (table of beaches and enjoy magnificent views of Loch Lomond and its nearby islands. Answer the questions (table of beaches and enjoy magnificent views of Loch Lomond and its nearby islands. Answer the questions (table of beaches and enjoy magnificent views of Loch Lomond and its nearby islands. Answer the questions (table of beaches and enjoy magnificent views of Loch Lomond and its nearby islands. Answer the questions (table of beaches and enjoy magnificent views of Loch Lomond and its nearby islands. Answer the questions (table of beaches and enjoy magnificent views of Loch Lomond and its nearby islands. Answer the questions (table of beaches and enjoy magnificent views of Loch Lomond and its nearby islands. Answer the questions (table of beaches and enjoy magnificent views of Loch Lomond and its nearby islands. Answer the questions (table of beaches) and table of tabl
	beaches and enjoy magnificent views of Eoch Lord treat yourself to some Loch Lomond ice credit at flearby Strice
1	printed on the back page), get dictif an ingert
	C = == +bo road 110W dilu do
	Start at Well's Rest, Where of the car park
>	the lorest trail.
1	first question.  Q3 How far are your from the village Q5 What is the name pier. At the end of the road
	of the forest trail:
1	snow at the top of a Magical runs alongside the local and
	Bell Commune Continue and you can
	a) Quartz b) 10 miles a bridge.
	b) The lookout point c) 12 miles c) Willerman Q7 What is the bridge
	through the forest, where the
	Well, towards the The Park Visitor Centre?
	chan and see it voll
	Defibrillator. b) Your cleans loch.
	On the bend in the road
	there is a road slull Explore
	showing the % of nills find beatings to hack
	gradient, what is it: Weir's Rest.
	a) 5%
	c) Red b) 10%
	c) 15%
	() 1570





## **Buchanan Primary School**

The eight children from Buchanan Primary School, just a few miles from The Tom Weir Statue in Balmaha have been visiting some of the Loch Lomond wonders that are right on their doorstep, with a school visit to Inchcailloch Island and a walk up Conic Hill.

Cara Melrose P5

On Inchcailloch Island keep an eve out for Fallow Deer, Ospreys, Dor Beetles, White Butterflies and Wild Geese.

Cara Melrose P5

**ff** I recommend Inchcailloch because the views are beautiful and the wildlife is great. The beach is amazing too.

> **ff** Balmaha is a busy village on the eastern shores of Loch Lomond. It is popular with walkers and tourists because it is part of the West Highland Way. I think that you should go to Balmaha because it has wonderful

sites to visit and has an

amazing beach.

Cara Melrose P5

Inchcailloch is a beautiful island on Loch Lomond and it means the isle of the old woman. It is easy to get to by boat from Balmaha. The highest point on the island is 85m and you can get lovely views from the summit across to Ben Lomond. Inchcailloch is the largest island in Loch Lomond. There are woodlands, wildlife and beaches.

In my opinion you should go to Inchcailloch because you could learn about what happened in olden times.

Harris McMillan P5


Conic Hill is 361m high, beside the village of Balmaha. You get amazing views of the loch and the islands. There is a good play area at the bottom.

Callan P5

## **Drymen Primary School**


Drymen Primary School is at the heart of a beautiful Loch Lomond village. The pupils of P4/5 chose to share some local history, including the story of a famous prisoner who was detained nearby during the Second World War. Drymen is the starting point of the Rob Roy Way and an overnight stop for walkers of the West Highland Way, the pupils have found out more about these popular walks and drawn pictures.





I started going to the Drymen Show when I was four. Some years my dad brought some cattle and sheep. More than 1000 people come to the Drymen show. My whole family goes every year. I go on the rides and buy cakes and sweets. My Mum buys me lunch and then we look around at the animals. There are also tractors.

by Beth Ronald P4/5



by Tessa Knowles P4/5

## **Jamestown Primary School**

Jamestown Primary School is in Balloch. Balloch is a gateway to the National Park and home to the headquarters of Loch Lomond & The Trossachs National Park. At Loch Lomond Shores in Balloch there are magnificent views of Ben Lomond. Pupils painted and drew photographs of the famous mountain that provides the loch with its name. Here are just a few of their wonderful pictures of Ben Lomond.


The pupils of Jamestown Primary School also told us why they like living near Loch Lomond...

"There is lots to do, this is a great place to live" zoe Colraine P7

"When the sunsets the colours reflect on the loch"

Cheryl McCreadie P7

"I love going on boats on the loch"



"I go to the parks with my friends" "I love listening to the birds singing" Gemma Meechan P6 Caitlin Boyd P4 "There are lots of parks and good views of Ben Lomond" Gregor Munn P5 "I love canoeing and paddling" Lois Walker P4 Jay Mackinson 8.2 Ben Lomond (198) 21

# **Luss Primary School**

Luss is a conservation village with a street of cottages that were built from the local quarry. Every year thousands of tourists come from all over the world to see the village, the pier and the stunning scenery of Loch Lomond and The Trossachs National Park.



There are seven pupils at Luss Primary School and all were involved in these pages. They chose to include photographs that they have taken of their village, along with some of its history, as well as details about their project to improve the numbers of Powan fish in the loch.



Luss Primary School has six green flags from Keep Scotland Beautiful and a total of four green awards. Luss Church is famous for holding hundreds of weddings each year, in fact more than anywhere else in Scotland, apart from Gretna Green.

> back into the loch where they have a normal chance of surviving. By Rhys

Down at Luss beach we have swans, ducks, Canadian geese and gulls more or less year round. Every year we have to chase a pair of ducks from nesting on our sports field before the grass cutters arrive. Pupils call them Donald and Daisy.

By Megan

Powan is a fresh water white fish found in Loch Lomond and Loch Eck. The population in Loch Eck is thriving but in Loch

Eck is thriving but in Loch
Lomond Powan are almost extinct. This is
because a fisherman accidently dropped
live bait into the Loch Lomond. There is
now more ruff than any other fish in Loch
Lomond. They eat powan eggs and have
driven the powan almost to extinction in
Loch Lomond.

POWAN
st extinct. This is
dently dropped
mond. There is
other fish in Loch
eggs and have
to extinction in

Pupils at Luss Primary School have been helping to tackle the problem. Every spring they have kept a tank of 100 eggs in their classroom until they hatch. They have been successful in hatching almost 100 fish each year and introducing them back into the loch where they have a normal chance of surviving.



CRUISE LOCH LOMOND

## **Arrochar Primary School**

Arrochar and Tarbet are in Argyll & Bute and can be reached by water, road and rail. The school selected children from across P1–7 to get involved in this project and their paintings feature the nearby Cobbler, the Three Lochs Way walk and Arrochar Church. They have also written some poems about Loch Lomond.

The beauty of Arrochar
The rugged landscape,
The wildlife and lochs
Peaceful and calm,
Sparkling waters in the rivers
The beauty of Arrochar

Wild, green grass in the fields Stags and red squirrels, Fir trees swaying in the wind, The walks up Ben Lomond The beauty of Arrochar

The sun sets behind the hills, Ready to say goodbye, To the deer, stags and red squirrels, Charming hills and still lochs, The beauty of Arrochar by Grace Logan P5



by Lochy Gregory P7



## **Gartocharn Primary School**

Gartocharn Primary School has a special connection to the Tom Weir story. Tom's wife Rhona was the Headmistress of this school for many years. Children from all classes have drawn pictures and shared their thoughts from a school walk to nearby Aber Shore.



At Shore Wood Beach, Paula from the RSPB came to meet us. She talked to us about the geese that migrate here every year and about the signs of spring to look out for as we walked along Shore Wood. It was really interesting as I love geese.

**Sophie Primrose** 

We walked to Endrick View Point. We stopped tin Shore Wood to do the amazing bug hunt using our bug hunting bags. We caught some different bugs in jars and tried to identify them using our bug identification cards. I found a black beetle and a leach. We played in the field for a wee bit.

#### **Kate Hopkins**





by Hollie Nicol

We stopped at the beach we saw two geese take off and fly over the loch. It was a lovely sight. We had some quiet time there doing observational drawings of the islands on the loch. It was lovely and peaceful as everyone was concentrating on their drawings.

#### Sandie Burnet




#### **Reflection of Tom Weir**

I think my affection for Loch Lomond makes it easy for me to relate to Tom Weir, a great icon of the Loch Lomond area. He loved having adventures, climbing mountains and rowing over the Loch

His wife was the head of Gartocharn Primary, so he would take the children on a day trip up the local hill, 'The Dumpling' so that they could see the spectacular view of the loch that he so

by LillyBelle Mohaut P7













Published by Friends of Loch Lomond & The Trossachs with funding assistance from Heritage Lottery Fund and design support from Loch Lomond & The Trossachs National Park Authority.